
5TH STREET EXTENSION PLANNING BOARD HEARING



ALAMEDA LANDING WATERFRONT

Alameda, California JUNE 10, 2019



Exhibit 1 Item 7-B, June 10, 2019 Planning Board Meeting



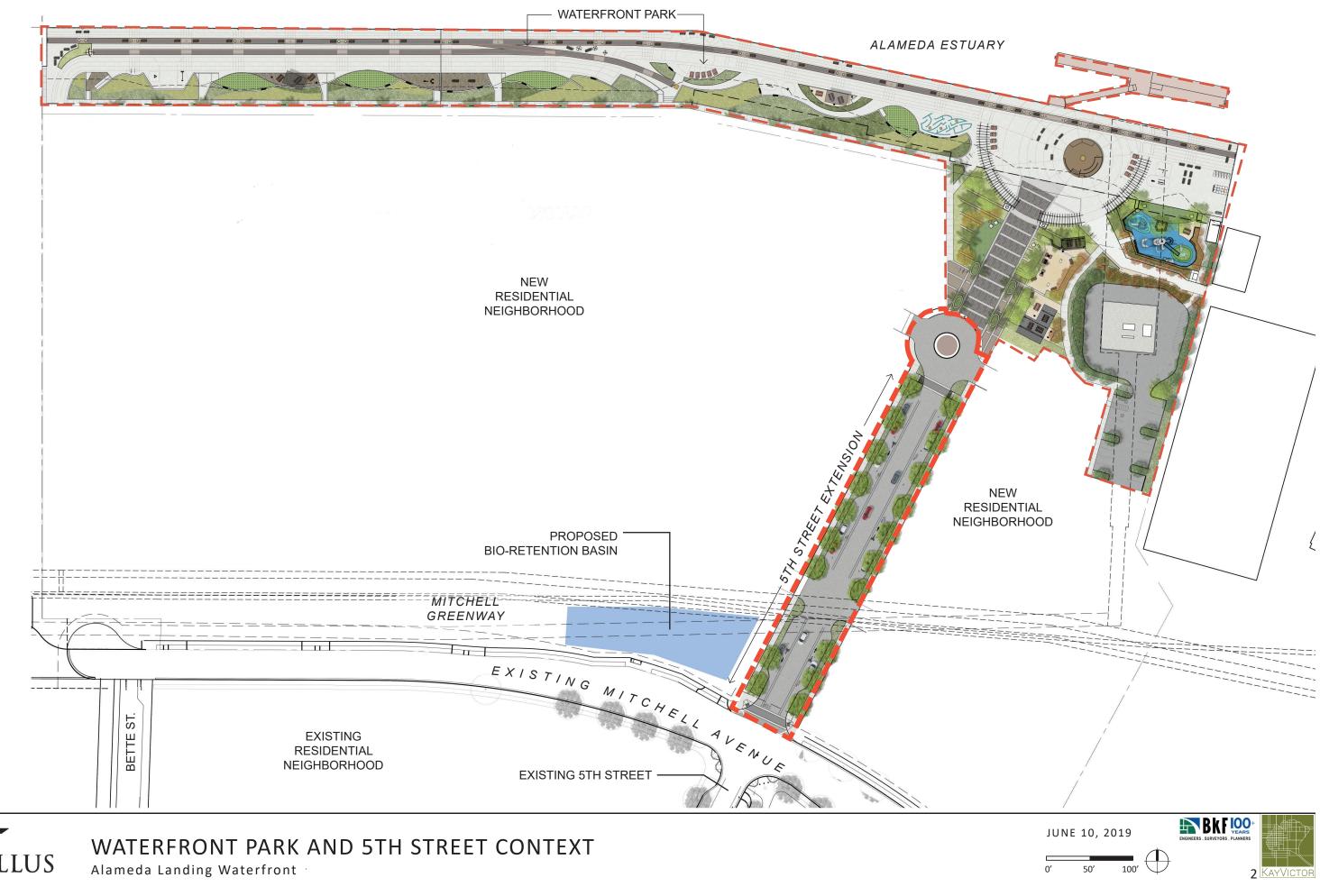




CATELLUS

WATERFRONT DEVELOPMENT AREA & EXISTING 5TH STREET CONTEXT Alameda Landing Waterfront

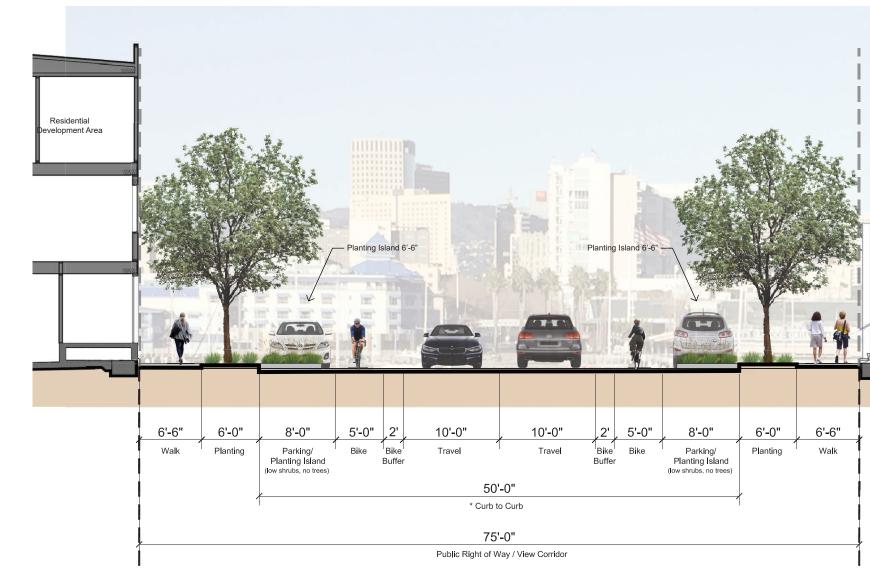




CATELLUS



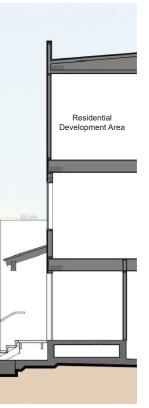
KEYMAP



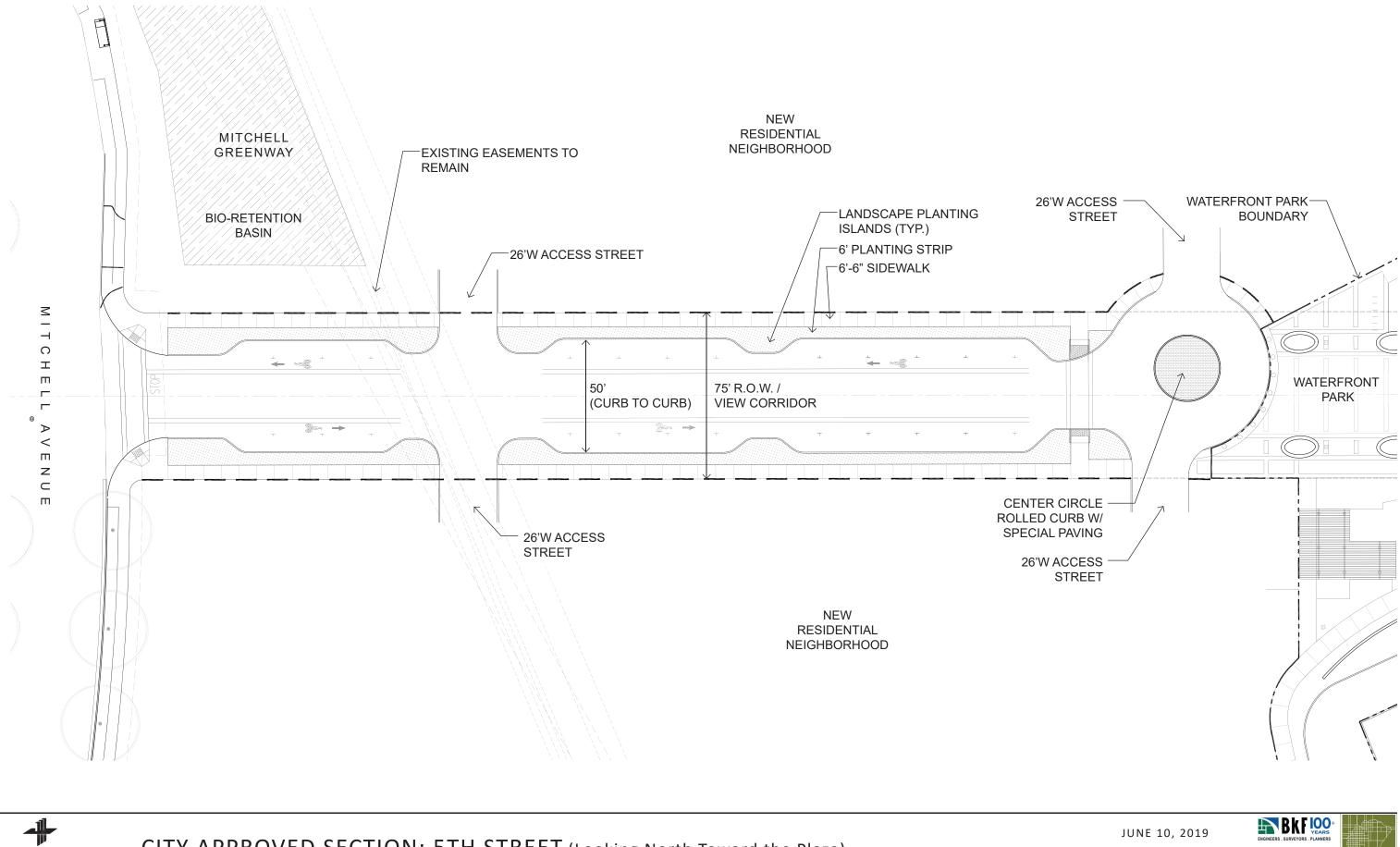
* NOTE: All wet utilities and gas lines will be accommodated within the curb to curb dimension.



PROPOSED 5TH STREET SECTION (Looking North Toward the Plaza) Alameda Landing Waterfront



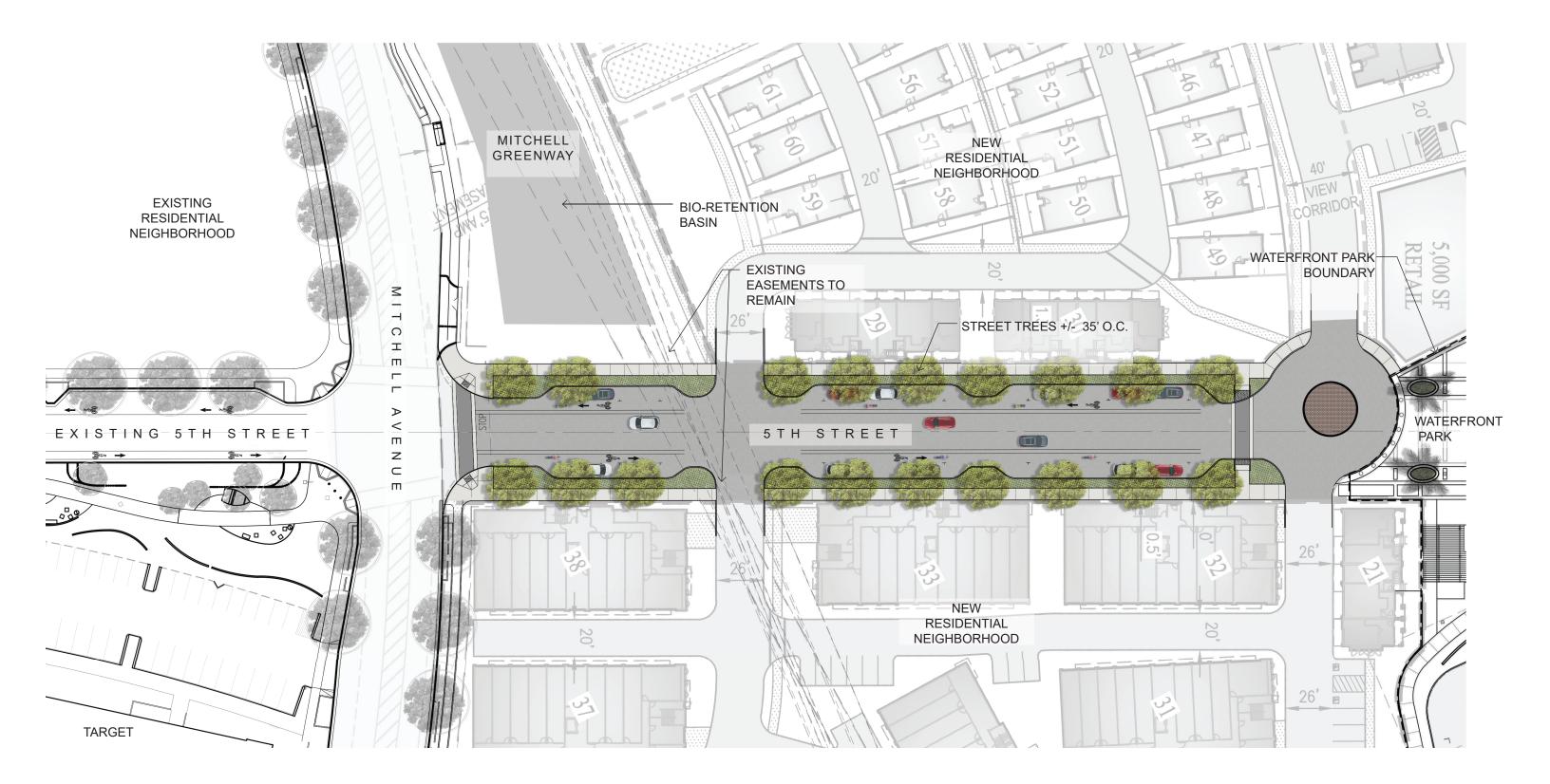
JUNE	10, 20	19	ENGINEERS . SURVEYORS . PLANNERS	
0′	5′	10'	3	KAYVICTOR



CITY APPROVED SECTION: 5TH STREET (Looking North Toward the Plaza) Alameda Landing Waterfront

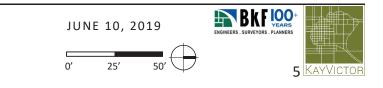
CATELLUS

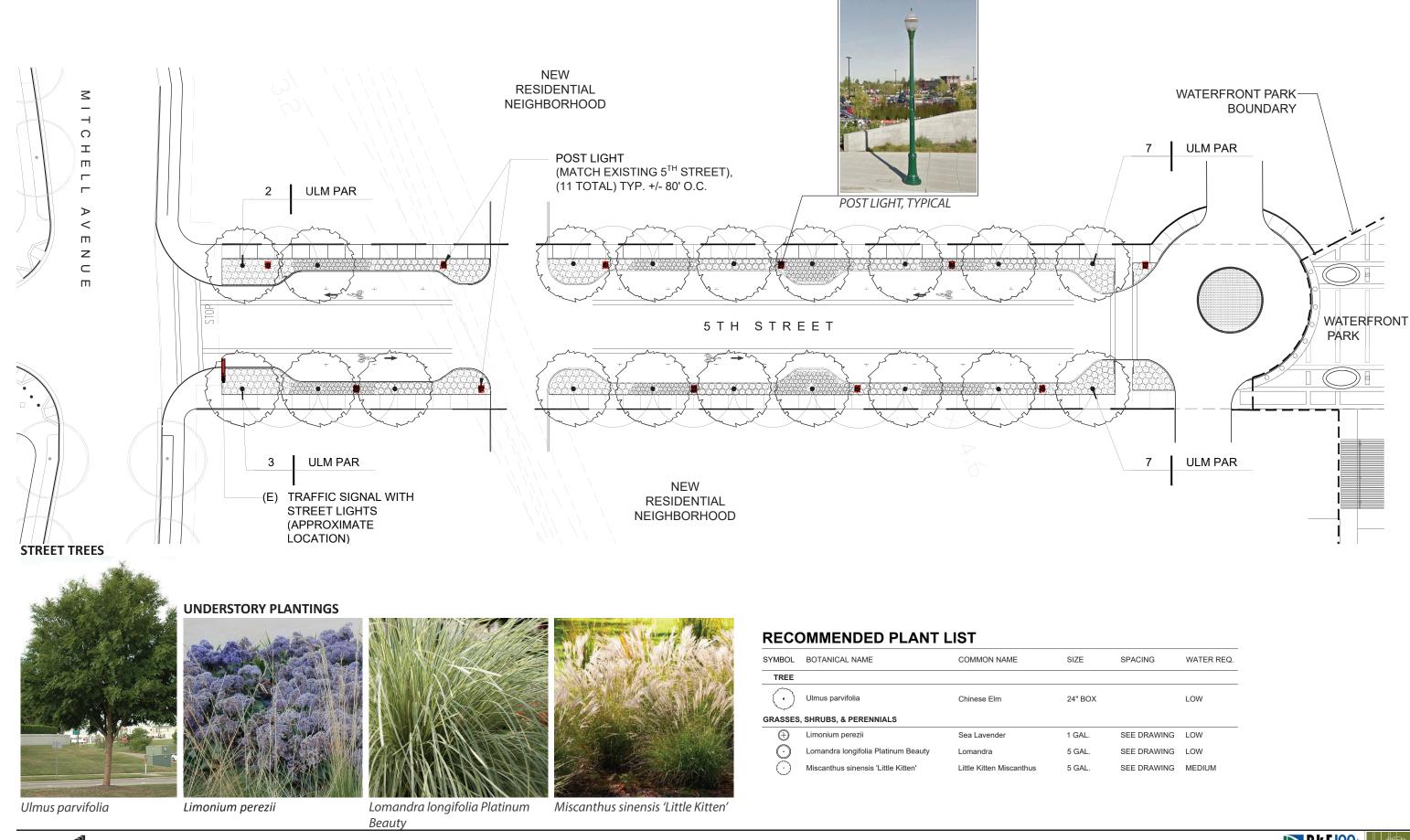




CITY APPROVED SECTION: 5TH STREET (Looking North Toward the Plaza) Alameda Landing Waterfront

CATELLUS







5TH STREET EXTENSION: PLANTING PLAN Alameda Landing Waterfront

SIZE	SPACING	WATER REQ.	
24" BOX		LOW	
1 GAL.	SEE DRAWING	LOW	
5 GAL.	SEE DRAWING	LOW	
5 GAL.	SEE DRAWING	MEDIUM	

